

পশ্চিমবঞ্চা पश्चिम बंगाल WEST BENGAL

D 379677

D 379677

2010 1350P15 2010 1320P15

Certified that this document is Admitted to registration. The Signature Sheet and the endorsement Sheets attached herewith are the parts of this document

> Addl Dist. Sub Registrar Kharagpur Dist Paschim Medinipur

DEED OF SALE

1 7 NOV 2017

Dist- Paschim Medinipur, P.S- Kharagpur (Local),

A SCHEDULE- Mouza- Taljuli, J. L. No- 239, L.R. Khatian No- 568, L.R. Plot No- 487, Measuring Area- 1.93 Decs., L.R. Plot No- 490, Measuring Area- 1.03 Decs., L.R. Plot No- 491, Measuring Area- 1.30 Decs. & L.R. Plot No- 492, Measuring Area- 0.50 Decs., total area in four plots= 4.76 Decs.


<u>B SCHEDULE</u>- Mouza- Taljuli, J. L. No- 239, L.R.Khatian No- 568, L.R. Plot No-487, Measuring Area- 0.965 Decs., L.R. Plot No-490, Measuring Area- 0.515 Decs., L.R. Plot No-491, Measuring Area- 0.65 Decs. & L.R. Plot No-492, Measuring Area- 0.25 Decs., total area in four plots= 2.38 Decs.

C SCHEDULE- Mouza- Taljuli, J. L. No- 239, L.R.Khatian No- 568, L.R. Plot No-487, Measuring Area- 0.965 Decs., L.R. Plot No- 490, Measuring Area- 0.515 Decs., L.R. Plot No- 491, Measuring Area- 0.65 Decs. & L.R. Plot No- 492, Measuring Area- 0.25 Decs., total area in four plots= 2.38 Decs.

Total area in A + B + C Schedule= 9.52 decs. Total value- Rs. 19,200/-

THIS INDENTURE made on this 25th day of September 2017.

Make singth By The Pench Hargender Soll of Me



জারিক নং গুলু বিশ্ব বিশ্ব ক্ষিত্র ক্ষান্ত কর্মন ক্রমন কর্মন ক্রমন ক্রমন ক্রমন ক্রমন ক্রমন ক্রমন ক্রমন ক্রমন ক্রমন

0.379677

sove thous and only



Addl Dist. Sub Registrar Kharagpur Dist Paschim Medinipur

1 7 NOV 2017

Khand By The Lingth Pour

Page No-2







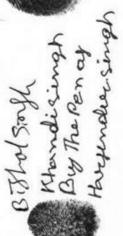


BETWEEN

(1) SMT. KHANDI SINGH, wife of Late Lakhi Singh, by religion- Bhumij (S.T), by Nationality- Indian, by occupation- House wife, resident of Mirpur, P.O.- Hijli, P.S.- Kharagpur (Local), Dist- Paschim Medinipur, State- West Bengal, Pin No- 721306, PAN No- JBVPS 7685L (2) SRI KOKA SINGH, son of Late Rajen Singh, by religion- Bhumij (S.T.), by Nationality- Indian, by occupation- Cultivation, resident of Mirpur, P.O.- Hijli, P.S.- Kharagpur (Local), Dist- Paschim Medinipur, State- West Bengal, Pin No- 721306, PAN No-JBVPS7682P (3) SMT. SHANTI SINGH, wife of Late Baburam Singh, by religion-Bhumij (S.T), by Nationality- Indian, by occupation- House wife, resident of Mirpur, P.O.- Hijli, P.S.- Kharagpur (Local), Dist- Paschim Medinipur, State- West Bengal, Pin No- 721306, PAN No- JBVPS 7064H (4) SRI BISHAL SINGH, PAN No- DVVPS1821L, (5) SRI BIKASH , both are sons of Late SINGH, PAN NO-JFGPS 5950P Baburam Singh, both by religion- Bhumij (S.T.), by Nationality- Indian, both are by occupation- Cultivation, both are resident of Mirpur, P.O.-Hijli, P.S.- Kharagpur (Local), Dist-Paschim Medinipur, State-West Bengal, Pin No-721306 (hereinafter called the 'VENDORS' which expression shall unless the context otherwise requires include the heirs, successors and representatives of the VENDORS) of the FIRST PART.

GED MINE

Hara singh By The Penog Hargender. Singh Soll of [2]







AND


(1) SRI SAROJ KUMAR NAYAK, son of Sri Satrughna Nayak, by faith-Hindu, by Nationality-Indian, by occupation-Business, residing at Sonamukhi, P.O.-Hijli, P.S.-Kharagpur (Town), A.D.Sub-Registry Office-Kharagpur, Dist-Paschim Medinipur, Pin No- 721306, PAN No-ANCPN8070A.

(2) SRI CHITTARANJAN MOHANTY, son of Sri Niranjan Mohanty, by faith- Hindu, by Nationality- Indian, by occupation- Business, residing at Jhapetapur, P.O.- Kharagpur, P.S.- Kharagpur (Town), A.D.Sub-Registry Office- Kharagpur, Dist- Paschim Medinipur, Pin No- 721301, PAN No- BHFPM3903D. (hereinafter called the 'VENDEES' which expression shall unless the context otherwise requires include the heirs, successors and representatives of the VENDEES) of the OTHER PART.

THIS INDENTURE is in respect of 9.52 decs. of jal land capable of vastu land in Mouza- Taljuli, J. L. No- 239, L.R.Khatian No- 568, L.R. Plot No- 487, Measuring Area- 3.86 Decs., L.R. Plot No- 490, Measuring Area- 2.06 Decs., L.R. Plot No- 491, Measuring Area- 2.60 Decs. & L.R. Plot No- 492, Measuring Area- 01 Decs.. as mentioned in Schedule hereunder "A", "B" & "C" for a consideration of Rs. 19,200/- (Rupees ninenteen thousand two hundred) only.

かるとのといろり

Kata singt By The Pend Hordensingh Dall of A.



WHEREAS the Vendors are lawfully seized and possessed of the Schedule property/land stated herein Schedule "A", "B" & "C" below as its owners which are free from all encumbrances which is mentioned and described in the schedule hereunder written and hereafter referred to as the said property.

WHEREAS the "A", "B" & "C" schedule property alongwith other proeprties being the L.R. Recorded property in the name of Kokil Singh, son of Late Ram Singh under L.R. Khatian No- 568 and while he was in possession over the "A", "B" & "C" schedule property alongwith other properties he died intestate leaving behind him three sons and daughter namely Rajen Singh, Gopal Singh & Smt. Khandi Singh (instant vendor No. 1) as his sole body of legal heirs and successors and thereby they inherited the said schedule property alongwith other property 1/3rd share each left by their decease father Late Kokil Singh.

AND WHEREAS said Rajen Singh while was in possession over his 1/3rd share he died intestate leaving behind him two sons namely Baburam Singh & Sri Koka Singh (instant vendor No. 2) as his sole body of legal heirs and successors and thereby they inherited the said schedule property alongwith other property 1/2th share each left by their decease father Late Rajen Singh.


AND WHEREAS said Baburam Singh while was in possession over his 1/2th share he died intestate leaving behind him, his widwod wife Smt. Shanti Singh (instant vendor No 3) and two sons namely Sri Bishal Singh & Sri Bikash Singh (instant vendor No. 4 & 5) as his sole body of legal heirs and successors and thereby they inherited the said schedule property alongwith other property 1/3rd share each left by their decease father/husband Late Baburam Singh.

AND WHEREAS by virtue of that inheritance instant vendor No. 1

Smt. Khandi Singh became the absolute owner of the "A" schedule property, instant vendor No. 2 Sri Koka Singh became the absolute owner of the "B" schedule property and instant vendor No. 3, 4 & 5 Smt. Shanti Singh, Sri Bishal Singh & Sri Bikash Singh became the jointly absolute owners of the "C" schedule property and since then the vendors jointly possessing of respective schedule property by paying due rents at the Sheresta of Govt. of West Bengal and since then they enjoying the said property with absolute right, title and interest over the same.

AND WHEREAS the vendors are need of money to solve some domestic affairs the vendors get necessary permission for sale the said land from Office of The Project officer-cum District Welfare Officer, B.C.W. Midnapore, vide Memo No- 0227 B.C.W./MID (P:) dated- 13.02.2017 by a consideration money of Rs. 19,200/- (Rupees ninenteen thousand two hundred) which is deemed to be the highest prevalent market value thereof. AND WHEREAS the vendees agreed to purchase the same by the proposed consideration money.

ment and the consideration of the sum of Rs. 19,200/- (Rupees ninenteen thousand two hundred) only paid by the vendees/purchasers to the vendors in presence of the witnesses simultaneously with the execution these present the receipt whereof the vendors doth hereby admit and acknowledge and on and from the same release and discharge the vendees/purchasers and the said property/land the vendors as benificial owners do hereby grant, convey, sale, transfer, assigns and assure unto and to the use of the said vendees/purchasers, their heirs, executors, free from all encumbrances.



TO HAVE AND TO HOLD the property/land hereby granted and conveyed unto and to the use of the said vendees/purchasers, their heirs, executors, administrators and assigns forever and the said vendors doth hereby for themselves their heirs, executors, administrators and assigns covenant with the said vendees/purchasers and declare that they have seized and possessed of and have not in any way encumbrances or charged or caused to be incumbered or charged the property/land to be conveyed by this deed of sale and that the said vendees/purchasers, their heirs, executors, administrators and assigns shall and may at all time peaceably and quietly possess and enjoy the said property/land without interruption, claim or demand whatsoever from or by the said vendors or any person or persons lawfully or equitably claiming from under on in trust for him/them and that the said vendors will and for all times to come at the request and cost of the said vendees/purchasers, their heirs, executors, administrators and assigns do or execute or cause to be done or executed all such acts, deed and things whatsoever for further and more perfectly assuring the title of the vendees/purchasers to the said property/land or any part thereof and the vendors further covenant that if transfer that the property/land hereby covenant by the vendors are not free from all encumbrances as herein before stated by them the vendors their heirs, executors, administrators and assigns will be civilly and criminally liable to the vendees/purchasers, their heirs, executors, administrators and assigns and all will be bound to make good any loss sustained by him or them and in support of this deed the vendors handed over to the vendee xerox copy of original L.R. Record and other related papers/ documents.

ingh By The Penage 12 poly 12 y Singh BOVI of 12 of 12

AND THAT there shall be no objection on the part of the vendors for necessary mutation in the office of the B.L. & L.R.O. Kharagpur- I.

IN WITNESS WHEREOF the said Vendors doth hereunto subscribed their hands and seal the day month and year mentioned at the outsaid.

"A" SCHEDULE

(DESCRIPTION OF THE PROPERTY/LAND)

Which sell by vendor No. 1 Smt. Khandi Singh.

Dist- Paschim Midnapore, P.S.- Kharagpur (Town), A.D.Sub-Registry Office- Kharagpur, Mouza- Taljuli, J. L. No- 239, L.R.Khatian No- 568 (five hundred fixty eight), Raiyati Satta.

L.R. Plot No- 487 (four hundred eighty seven), Measuring Area- 1.93 (one point nine three) Decs..

L.R. Plot No- **490** (four hundred ninenty), Measuring Area- **1.03** (one point zero three) Decs..

L.R. Plot No- **491** (four hundred ninenty one), Measuring Area- **1.30** (one point three zero) Decs.

L.R. Plot No- 492 (four hundred ninenty two), Measuring Area- 0.50 (ziro point five zero) Decs.

Total area in four plots in "A" Schedule= 4.76 (four point seven six) Decs.

Jal Land at present Bastu Land.

4 DE CONTEND

"B" SCHEDULE

(DESCRIPTION OF THE PROPERTY/LAND)

Which sell by vendor No. 2 Sri Koka Singh.

Dist- Paschim Midnapore, P.S.- Kharagpur (Town), A.D.Sub-Registry Office- Kharagpur, Mouza- Taljuli, J. L. No- 239, L.R.Khatian No- 568 (five hundred fixty eight), Raiyati Satta.

L.R. Plot No- 487 (four hundred eighty seven), Measuring Area- 0.965 (zero point nine six five) Decs..

L.R. Plot No- **490** (four hundred ninenty), Measuring Area- **0.515** (zero point five one five) Decs..

L.R. Plot No- **491** (four hundred ninenty one), Measuring Area- **0.65** (zero point six five) Decs.

L.R. Plot No- 492 (four hundred ninenty two), Measuring Area- 0.25 (ziro point two five) Decs.

Total area in four plots in "B" Schedule= 2.38 (two point three eight) Decs.

Jal Land at present Bastu Land.

Refer singh By the Penag Horsender, singh [BET 1249] DONIS OF [2]

"C" SCHEDULE

(DESCRIPTION OF THE PROPERTY/LAND)

Which sell by vendor No. 3, 4 & 5 Smt. Shanti Singh, Sri Bishal Singh & Sri Bikash Singh.

Dist- Paschim Midnapore, P.S.- Kharagpur (Town), A.D.Sub-Registry Office- Kharagpur, Mouza- Taljuli, J. L. No- 239, L.R.Khatian No- 568 (five hundred fixty eight), Raiyati Satta.

L.R. Plot No- 487 (four hundred eighty seven), Measuring Area- 0.965 (zero point nine six five) Decs..

L.R. Plot No- **490** (four hundred ninenty), Measuring Area- **0.515** (zero point five one five) Decs..

L.R. Plot No- **491** (four hundred ninenty one), Measuring Area- **0.65** (zero point six five) Decs.

L.R. Plot No- 492 (four hundred ninenty two), Measuring Area- 0.25 (ziro point two five) Decs.

Total area in four plots in "C" Schedule= 2.38 (two point three eight) Decs.

Jal Land at present Bastu Land.

Total area in comprised of "A", "B" & "C" Schedule= 9.52 (nine point five two) decs.

Jointly Butted & Bounded by "A", "B" & "C" Schedule Property


North- 12 ft wide Kancha Road. South- 15 ft wide Kancha Road.

East- 12 ft wide Kancha Road. West- Gopal Singh and others.

Receipt of Consideration money - Total Sale Value- Rs. 19,200/Govt. Assessed Value- Rs. 13,36,608/-

Annual rent is payable to the B.L.&L.R.O. KGP- I on behalf of the State of West Bengal.

Katensingh By The Penes Hoodendeer singh MPI of [2)



Witnesses

2 May wills (Modes

Drafted By:

Biswades Chatteriec.

Biswadeb Chatterjee

Deed Writer

L.C. No- 1378/2001

A.D.S.R. Kharagpur


Mithun hams. Type By:

Mithun Karar

This Deed is complited in 10 pages including stamp papers and there are 2 nos of witness. One additional page containing fingure prints of the Vendor and the Vendee has been annexed hereto forming part of the Deed.

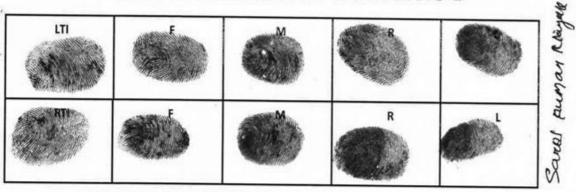
Bishol singh

By The Pen of Harfonder singh
Harfender Singh






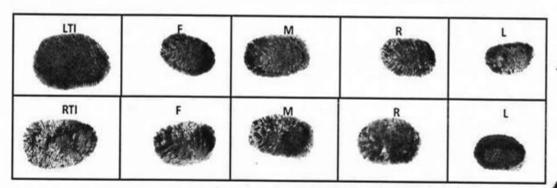
THUMB IMPRESSION OF VENDEE NO-1



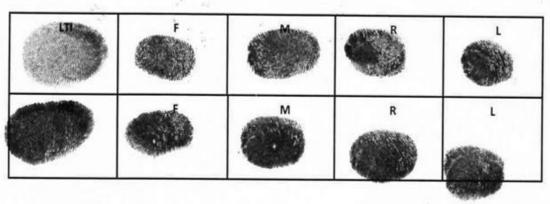
THUMB IMPRESSION OF VENDEE NO-2



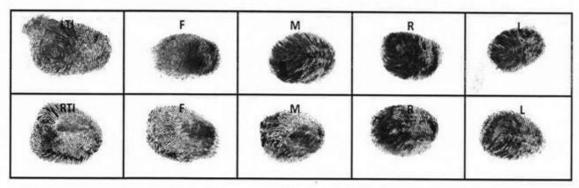
THUMB IMPRESSION OF VENDOR NO-1



THUMB IMPRESSION OF VENDOR NO-2

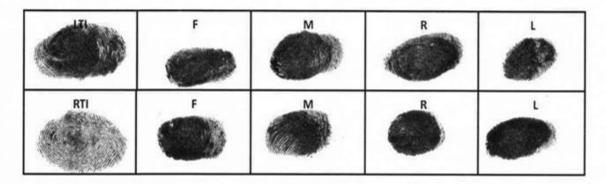


THUMB IMPRESSION OF VENDOR NO-3



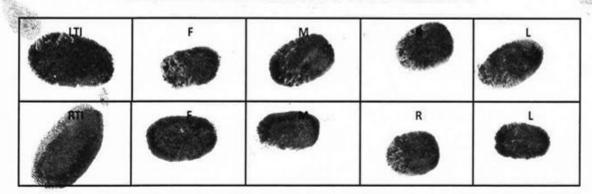
SIGNATURE SOUL OF SHO

THUMB IMPRESSION OF VENDOR NO-4




SIGNATURE BISMASINH


THUMB IMPRESSION OF VENDOR NO-5



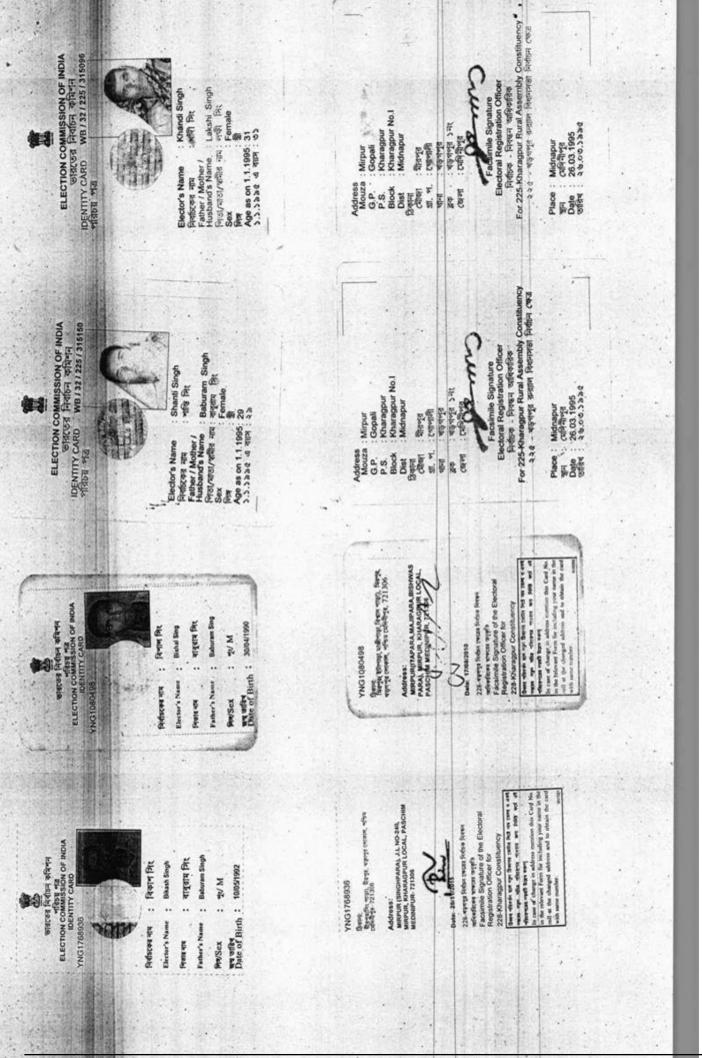
SIGNATURE [DI TH P)















রাজস্ব আধিকারিকের কার্য্যলয় ১৪সি ধারায় পশ্চিমবঙ্গ ভূমি ও ভূমি সংস্কার আইন - ১৯৫৫ তথা প্রকল্প আধিকারিক, তথা জেলা উন্নয়ন আধিকারিক

প্রকল্প আধিকারিক, তথা জেলা উন্নয়ন আধিকারিক অনগ্রসর সম্প্রদায় কল্যান বিভাগ পশ্চিম মেদিনীপুর।

স্মারক সংখ্যা <u>- ০২২৭</u> বি.সি.ডব্রু./মিড্(পঃ)

তারখিঃ ১৩.০২.২০১৭

আদেশনামা

ুকাকিল সিং, এর পুত্র ুরাজেন সিং, কন্যা খাঁদী সিং, ুরাজেন সিং, পুত্র (১) কোকা সিং, পুত্র - (২) ুবাবুরাম সিং, বৌমা - শ্রীমত্যা শান্তি সিং, ছেলে - বিশাল সিং, ছেলে - বিকাশ সিং কর্তৃক পেশকরা গত ইং-১৬.০৯.২০১৪ তারিখের আবেদনে তলজুলি মৌজা, জে.এল. নং ২৩৯, দাগ নং ৪৯০, ৪৯১, ৪৯২, ৪৮৭, মোট - ৯.৫২ ডেঃ শতক জমির মধ্যে অ-আদিবাসী সম্প্রদায় ভূক্ত (১) সরোজ কুমার নায়েক, পিতা - শক্রঘু নায়েক, (২) চিত্তরঞ্জন মাহান্তি, পিতা - নিরঞ্জন মাহান্তি কে বিক্রি কারার জন্য অনুমোদন চেয়েছেন, যা সম্যক মূল্যায়িত হয়েছে।

ট্রআবেদনের স্বপক্ষে সুপারিশকৃত নিম্নলিখিত পদাধিকারীদের পেশ করা ঃ -

- ক) সমষ্টি উন্নয়ন আধিকারিক খড়গপুর স্মারক নং ৩৭৮, তারিখ ১৮.০৬.২০১৫।
- খ) বুক ভূমি ও ভূমি সংস্কার আধিকারিক খড়াপুর, স্মারক নং ৩২৮, তারিখ ২৩.০৯.২০১৫।
- গ) সভাপতি খড়গপুর পৌরসভার/পঞ্চায়েত সমিতি স্মারক নং ৪৮২, তারিখ -২১.০৯.২০১৫।
- ঘ) সহকারী জেলা সাব-রেজিষ্ট্রীর খড়াপুর, স্মারক নং ৭৯৩, তারিখ ২৭.১০.২০১৫। পত্রসমূহ বিবেচনা করা হল।

এতদ্বিষয়ে ১২.০১.২০১৭ তারিখের শুনানীতে আবেদনকারী ১ম পক্ষ এবং জমি ক্রয়ে ইচ্ছুক ২য় পক্ষের বক্তব্য অনুযায়ী উক্ত জমি যে ১ম পক্ষের নৈমিত্তিক জীবিকা নির্বাহের জন্য সহায়ক নয় তাঁহার পক্ষে উক্ত জমির দেখভাল করা সম্ভবপর না হওয়ায় নিজ বাড়ীর সন্নিকটবর্তী জমি ক্রয় করিতে ইচ্ছুক তা অনুধাবন করা গেল। উভয়পক্ষের আলোচনা ও চুক্তি মোতাবেক ২য় পক্ষ ১ম পক্ষকে উক্ত জমি ক্রয়ের বিনিময়ে পতি শতক ২,০০০ টাকা হারে, মোট - ৯.৫২ ডেসিমেল জমির মূল্য ১৯,২০০.০০ টাকা।

ক) বিক্রয় মূল ১৯,২০০.০০ টাকা খাঁদী সিং, শ্রীমত্যা শান্তি সিং, বিশাল সিং, বিকাশ সিং নামে যে কোন জাতীয় ব্যাঙ্কে স্থায়ী আমানত হিসাবে প্রদান করবেন বলে অঙ্গীকার করিলেন, যাহা প্রথম পক্ষের চাষযোগ্য উপরিউক্ত আবেদন ও তদুপোযোগী আবেদনকারীর পক্ষে ২য় পক্ষের চাষযোগ্য জমি ক্রয় ও অবশিষ্ট ন্যায্য মূল্য প্রদানের প্রতিশ্রুতিমোতাবেক, পশ্চিমবঙ্গ ভূমি ও ভূমি সংস্কার আইন ১৯৫৫ এর ১৪(গ) ধারা মোতাবেক শর্তসাপেক্ষ উক্ত জমির বিক্রয় ও ক্রয় অনুমোদন করা হল।

প্রকাশ থাকে যে, ২য় পক্ষ অনুমোদন পত্রে উল্লিখিত মূল্য প্রদান সংক্রান্ত শর্ত পালন করলেই ১ম পক্ষের নির্দ্ধারিত জমি ক্রয় করতে পারবেন।

২য় পক্ষকে আগামী ২৯০ দিনের মধ্যে শর্ত মোতাবেক জন্য প্রদানের ব্যবস্থা করতে আদেশ দান করা হল। অন্যথায়, এই অনুমোদন বাতিল বলে গণ্য হবে।

– তপশীলি সম্পত্তির বিবর্ন –

~	r) যাহা হস্তান্তর	হইবে ঃ	0.1	गान गन्याख	<u>র ।ববরন</u> –	
	মৌজার নাম		খতিয়ান নং	দাগ নং	জমির বিবরন	জমির বর্তমান
	তলজুলি	২৩৯	৫৬৮	৪৯০, ৪৯১	৯.৫২ ডেঃ	সরকারী মূল্য ১৯,২০০.০০
18	District Way			৪৯২		
3411	District Wellero	2		869		



বাজ্বাই আধিকারিক Medialaca ১৪সি, ধারায় পশ্চিমবঙ্গ ভূমি ও ভূমি সংস্থার আইন, ১৯৫৫ তথা প্রকল্প আধিকারিক, তথা জেলা উন্নয়ন আধিকারিক অনগ্রসর সম্প্রদায় কল্যান বিভাগ পশ্চিম মেদিনীপুর।

স্মারক সংখ্যা - ০২২৭/(৩) বি.সি.ডব্রু./মিড্(পঃ)

তারিখ-১৩.০২.২০১৭

অনুলিপি, প্রয়োজনীয় ব্যবস্থা গ্রহনের জন্য প্রেরন করা হল ঃ -

১ ঐ অতিরিক্ত জেলা নিবন্ধন আধিকারিক, খড়াপুর। ২য় পক্ষ কতৃক জমির মূল্য প্রদানের উপরিবর্ণিত শর্তাদি পূরন না হওয়া পর্যন্ত ১ম পক্ষের জমি ২য় পক্ষের নামে ক্রয় নিবন্ধন সমপন্ন না করার অনুরোধ করা হল।

২। (১) কোকা সিং, (২) ৺বাবুরাম সিং, পিতা - ৺রাজেন সিং, স্ত্রী গ্রীমত্যা শান্তি সিং, বিশাল সিং, বিকাশ সিং, গ্রাম - মিরপুর, পোঃ -হিজলী, থানা -খড়াপুর (লোকাল), জেলা- পশ্চিম মেদিনীপুর। ৩। (১) সরোজ কুমার নায়েক, পিতা - শক্রঘ্ন নায়েক, (২) চিত্তরঞ্জন মাহান্তি, পিতা - নিরঞ্জন মাহান্তি, গ্রাম - সোনামুখী, সাউথ ইস্টার্ন রেলওয়ে, খড়াপুর, পোঃ -হিজলী, থানা -খড়াপুর (লোকাল), জেলা-



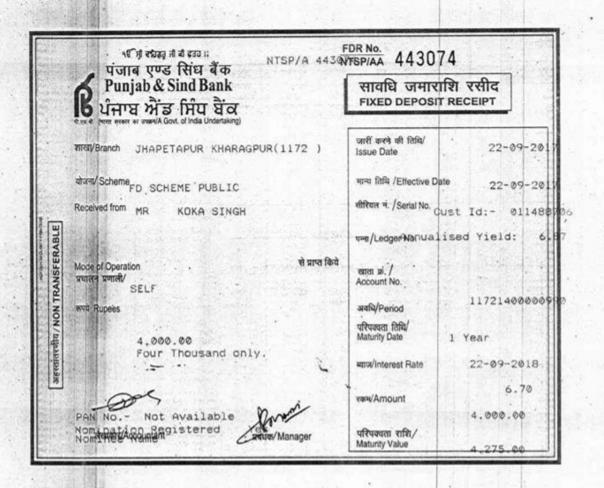
১৪সি, ধারায় পশ্চিমবঙ্গ ভূমি ও ভূমি সংস্কার আইন, ১৯৫৫ তথা

প্রকল্প আধিকারিক, তথা জেলা উন্নয়ন আধিকারিক অনগ্রসর সম্প্রদায় কল্যান বিভাগ পশ্চিম মেদিনীপুর।

Also a	ांजाब नैशनल बैंक 🤘 punjab natio	CONTRACTOR OF THE PARTY OF THE
100 m	20 AHARRAGE 211010009 120700DP00021692	Place, Now Diffus NATAGE Application of the Place of the
Anni Shanning HR/Resident of Virus Shanning	XIRPUR BIJLI, VEST NIDHAPORE, KRARAGPUR, VEST BENGAL, VEST BENGAL	The craw Soupers the Craws of Colons
The second secon	# Course Super Sup	per armum - Dong Dungon reationed Dong Per arm original Dong per armum - Dong Decodory of interest payable care of the Dong Decodory of interest payable care of the Dong Decodory of Interest Decodors of the Dong Decodory of Interest Decodors Dong Decodory of Interest Decodors Dong Decodory of Interest Decodors Dong Decodors Deco
WULTI BENE	Sent / Communications of the Communication of the C	ACTION OF THE STATE OF THE STAT
त्वपूर्ण सूचना के बद्द करने इस तक्ष	a unit vite relient and all ples and is a purious reprised to the control of the	Control September 100 Country of the control of the
Justine Court / Out	cisna होशहल बैंक 🔘 punjab natio	PERSONAL PROPERTY AND PROPERTY
ospa singarin g bani / pur	about of (n का: 7; भीलाएपी काम प्लेस, नई दिल्ली) / should show (H.O.: 7, 8hikhalji Cama san rectioned bank purpot nationed bank outroom THI USE year rectioned bank that / should show an other / should show a country should be not the should be not shoul	New Deini) I www.pnbindia.in chrosso chrosso D NV Pari 3 2 0 7 2 5
organ Segurio poch Segurio organizations organization 12	CONFIRMATION OF DEPOSIT Secure Services Service	New Deini) 1 www.pnbindla.in
anchi Officer An	CONFIRMATION OF DEPOSIT Service States of the Confirmation of the	New Deini) www.pnbindia.in Or real prior bond D NV year point his Greater bon To not point of bond To not point his Greater bon AD 6R35 news 8g/for nines only The real point bond The real point bon
anchi	The control of the co	New Deini)
anch Out (Free P. P. 121 Andrew / Special (Company) An	Company Comp	New Deshi www.pnbindla.in chestorical board chestorical boar
CONTROL PARTIES OF TREE TABLE OF T	The State of the S	New Dehil)

Conta Superior Star Carrier Superior Conference Superior Conferenc	हल्ले) (HO: 7, Bhikhu जमा—पुष्टि FIRMATION OF DEPOSIT	iji Cama Place, New De	www.pobindia.in
AGPUNITED THE VACABLE CHAOTA NEWS SET ST. RE-COUNTED TO NO. 321700 ET1009893 AL STEE ST. CANADA S	SIGN MEANAGEOUNI NO. 320700DP00023683	RT Calcol	Direction of Manager of Communication of
Some control purpose and the control points of the control of the	of state for at the rate of	6 505 Sheri do se di per annum	bone / played facilizated be bone / purgodo facilização be una displayated film / depure bone / played beneva bayeda una Periodola di travest bayeda.
The NATION OF THE CONTROL OF THE	and 14 of 1 deligible of the following to be	s crecky2 HAPNo	SANTI SINGE COLUMN COLU
comes board purpose replaced board purpose reclaims board por common and purpose replaced board por common board purpose replaced board property and the purpose replaced board property and the purpose replaced board property and purpose replaced board property and purpose board pur	on the second of	CONTRACTOR OF THE PARTY OF THE	Signatory (GBPA No.)

(u.का. 7, भीखाएकी कामा प्लेस. वर्ड हिम्मा क्रिक्ट महाराजकी काम क्रिक्ट काम्याक स्थापना क्रिक्ट हिम्मा क्रिक्ट काम क्रिक्ट क्रिक्ट काम्याक क्रिक्ट काम्याक क्रिक्ट हिम्मा क्रिक्ट क्रिक्ट क्रिक्ट क्रिक्ट क्रिक्ट क्रिक्ट कर्	THE USE OF THE PARTY OF THE PAR	NA ON	WONAL www.pobindia.ir
PUNTABETARYANDAS DIETOTA MES SIS ET No CONTONER LD. No.	IN Alter Account No.	3.	Pathanol of St. Mary on of Operation
comment of the commen	3207000P00023665	100	P. No. of the Control
ARTI/Resident of ablinostonal bank/purpor resident	WEST BENGAL, WEST BENGAL	A DOCUMENT	क्षात्का की सारीक/Date of Majo
Section of the Actual Section of	ा की अवधि के लिए at the rate of 5,600	ghri it ir it per annum	park / pwysb / extronst k nu dhywnyr ddy / chun
kupees purgate national pant purgan growns was by	And control to the control of the co	sale millete	Periodicity of Interest payable
Self-aris de arbanoparatismo Sono self-aris Se	Travers of Altha Octo of Meaning uttravers and Altha Country uttravers and Altha Country of the	non / ca	bone / purpob rectioned to durationary library crosses Malest/Nomination
NULTI BENEFIT DEF-MATURIT BEDEVAL AC-	No Repayat AC	Heave / ca	na Sesaran Bad / cram to the County (to those), b
pout designer and requested burgers and challeng and the series ar	THE RESERVE OF THE PROPERTY OF THE PARTY OF	(VPST82)L	ner Stemmen Ether / Crons Scott / pumps restored to see Stemmen Step / Stems
पन आपर्स उपराक्त जामें प्रति स्वीकार करने की पुष्टि करते हैं । We confirm having accepted from you the above deposit.	May Ken	o retional	sont/purico reatoros b to Statutos City/ statu
गहत्वपूर्ण सूचना के लिए कृपया पृष्ठ के पीछे देखें।	Authorised Signatory (GBPA No.)	प्राधिक्त हसता Authorized S	Rect (Statute Ho)





भारत सरकार GOVT OF INDIA



स्थायी लेखा संख्या कार्ड Permanent Account Number Card

JBVPS7682P

KOKA SINGH

पिता का नाम / Father's Name RAJEN SINGH

जन्म की तारीख/Data of Birth 17/03/1968





इस कार्ज के खोने/पाने पर कृषया सृषित करें/लीटाएं: आयकर पेन सेवा इकार्ड, एन एस डी एल 5 वी मंजिल, मंत्री स्टर्लिंग, प्लीट नं. 341, सर्वे नं. 997/8, मोजल कारोगी, टीप बंगला चौक के पास,

If this card is lost/someone's lost card is found, please inform/return to:

Income Tax PAN Services Unit, NSDL
5th Floor, Mantri Sterling.
Plot No. 341, Survey No. 997/8,
Model Colony, Near Deep Bungalow Chowk,
Pune - 411 016.

Tel: 91-20-2721 8080, Fax: 91-20-2721 8081 e-mail: tininfo@nsdl.co.in



इस कार्ड के खोने/पाने पर कृषया सृषित करें/लीटाएं:
आधकर पेन सेवा इकाई, एन एस डी एल
5 वी मंत्रिल, मंत्री स्टिलिंग,
एलीट नं. 341, सर्वे नं. 997/8,
मंडिल कालोनी, टीप बंगला चीक के पास,
पुणे - 411 016.
If this card is lost / someone's lost card is found,
please inform / return to:
Income Tax PAN Services Unit, NSDL
5th Floor, Mantri Sterling,
Plot No. 341, Survey No. 997/8,
Model Colony, Near Deep Bungalow Chowk,
Pune - 411 016.

Tel: 91-20-2721 8080, Fax: 91-20-2721 8081 e-mail: tininfo@nsdl.co.in



जन्म की नारीख / Date of Sirth 02/04/1972



इस कार्ड के खोने/याने पर कृपया सुवित करें/सीटाएं: आयकर पैन मेवा इकार्ड, एन एम डी एल 5 वी मेकित, मंत्री स्टलिंग, एसीट नं. 341, सर्वे मं. 997/8, मॉडल कालोनी, टीप बंगला चीक के पास, पुने - 411 016.

If this card is lost/someone's lost card is found, please inform/return to:

Income Tax PAN Services Unit, NSDL 5th Floor, Mantri Sterling, Plot No. 341, Survey No. 997/8, Model Colony, Near Deep Bungalow Chowk, Pune - 411 016.

Tel: 91-20-2721 8080, Fax: 91-20-2721 8081 c-mail: tininfo@nsdl.co.in

Major Information of the Deed

Deed No :	I-1010-07857/2017	Date of Registration	17/11/2017	
Query No / Year	1010-0001350612/2017	Office where deed is reg	gistered	
Query Date	Query Date 22/09/2017 8:39:15 AM		District: Paschim	
Applicant Name, Address & Other Details Biswadeb Chatterjee Khelar, Thana: Kharagpur, District: Pa Mobile No.: 9733037545, Status: Deed			BENGAL, PIN - 721301,	
Transaction		Additional Transaction		
[0101] Sale, Sale Document				
Set Forth value		Market Value		
Rs. 19,200/-		Rs. 13,36,608/-		
Stampduty Paid(SD)		Registration Fee Paid		
Rs. 80,196/- (Article:23)		Rs. 13,366/- (Article:A(1))		
Remarks	Received Rs. 50/- (FIFTY only) from area)	the applicant for issuing t	he assement slip.(Urban	

Land Details:

District: Paschim Midnapore, P.S:- Kharagpur Town, Municipality: KHARAGPORE, Mouza: TALJULY

Sch	Plot	Khatian	Land	Use	Area of Land	SetForth	Market	Other Details
No	Number	Number	Proposed	ROR		Value (In Rs.)	Value (In Rs.)	
L1	LR-487	LR-568	Vastu	Jal	3.86 Dec	7,785/-		Width of Approach Road: 15 Ft., Adjacent to Metal Road,
L2	LR-490	LR-568	Vastu	Jal	2.06 Dec	4,155/-		Width of Approach Road: 15 Ft., Adjacent to Metal Road,
L3	LR-491	LR-568	Vastu	Jal	2.6 Dec	5,243/-	3,65,040/-	Width of Approach Road: 15 Ft., Adjacent to Metal Road,
L4	LR-492	LR-568	Vastu	Jal	1 Dec	2,017/-	1,40,400/-	Width of Approach Road: 15 Ft., Adjacent to Metal Road,
		TOTAL :			9.52Dec	19,200 /-	13,36,608 /-	
	Grand	Total :			9.52Dec	19,200 /-	13,36,608 /-	

Seller Details:

SI No	Name,Address,Photo,Finger print and Signature				
1	Name	Photo	Fringerprint	Signature	
	Shri Koka Singh Son of Late Rajen Singh Executed by: Self, Date of Execution: 25/09/2017 , Admitted by: Self, Date of Admission: 25/09/2017 ,Place : Office	(639)		Retasingh By The Penas Hardender singh	
		25/09/2017	LTI 25/09/2017	25/09/2017	

Mirpur, P.O:- Hijli, P.S:- Kharagpur, District:-Paschim Midnapore, West Bengal, India, PIN - 721306 Sex: Male, By Caste: Schedule Tribe, Occupation: Cultivation, Citizen of: India, PAN No.:: JBVPS7682P, Status: Individual, Executed by: Self, Date of Execution: 25/09/2017, Admitted by: Self, Date of Admission: 25/09/2017, Place: Office

2	Name	Photo	Fringerprint	Signature
	Smt Shanti Singh Wife of Late Baburam Singh Executed by: Self, Date of Execution: 25/09/2017 , Admitted by: Self, Date of Admission: 25/09/2017 ,Place : Office			2011/06 P160
		25/09/2017	LTI 25/09/2017	25/09/2017

Mirpur, P.O:- Hijli, P.S:- Kharagpur, District:-Paschim Midnapore, West Bengal, India, PIN - 721306 Sex: Female, By Caste: Schedule Tribe, Occupation: House wife, Citizen of: India, PAN No.:: JBVPS7064H, Status: Individual, Executed by: Self, Date of Execution: 25/09/2017, Admitted by: Self, Date of Admission: 25/09/2017, Place: Office

3	Name	Photo	Fringerprint	Signature
	Shri Bishal Singh Son of Late Baburam Singh Executed by: Self, Date of Execution: 25/09/2017 , Admitted by: Self, Date of Admission: 25/09/2017 ,Place : Office			Bishol Singh
		25/09/2017	LTI 25/09/2017	25/09/2017

Mirpur, P.O:- Hijli, P.S:- Kharagpur, District:-Paschim Midnapore, West Bengal, India, PIN - 721306 Sex: Male, By Caste: Hindu, Occupation: Cultivation, Citizen of: India, PAN No.:: DVVPS1821L, Status: Individual, Executed by: Self, Date of Execution: 25/09/2017, Admitted by: Self, Date of Admission: 25/09/2017, Place: Office

4	Name	Photo	Fringerprint	Signature
	Shri Bikash Singh Son of Late Baburam Singh Executed by: Self, Date of Execution: 25/09/2017 , Admitted by: Self, Date of Admission: 25/09/2017 ,Place : Office			[] [] John J. o.
		25/09/2017	LTI 25/09/2017	25/09/2017

Mirpur, P.O:- Hijli, P.S:- Kharagpur, District:-Paschim Midnapore, West Bengal, India, PIN - 721306 Sex: Male, By Caste: Schedule Tribe, Occupation: Cultivation, Citizen of: India, PAN No.:: JFGPS5550P, Status: Individual, Executed by: Self, Date of Execution: 25/09/2017, Admitted by: Self, Date of Admission: 25/09/2017, Place: Office

5	Name	Photo	Fringerprint	Signature
	Smt Khandi Shing (Presentant) Wife of Late Lakhi Singh Executed by: Self, Date of Execution: 25/09/2017 , Admitted by: Self, Date of Admission: 25/09/2017 ,Place : Office			Rhospli Sengh Bey The Penas Hectender Singh
		25/09/2017	LTI 25/09/2017	25/09/2017

Mirpur, P.O:- Hijli, P.S:- Kharagpur, District:-Paschim Midnapore, West Bengal, India, PIN - 721306 Sex: Female, By Caste: Schedule Tribe, Occupation: House wife, Citizen of: India, PAN No.::

JBVPS7685L, Status :Individual, Executed by: Self, Date of Execution: 25/09/2017

, Admitted by: Self, Date of Admission: 25/09/2017 ,Place: Office

Buyer Details:

SI No	Name,Address,Photo,Finger print and Signature
	Shri Saroj Kumar Nayak Son of Shri Satrughna Nayak Sonamukhi, P.O:- Hijli, P.S:- Kharagpur, District:-Paschim Midnapore, West Bengal,
	India, PIN - 721306 Sex: Male, By Caste: Hindu, Occupation: Business, Citizen of: India, PAN No.:: ANCPN8070A,
	Status :Individual, Status : Not Executed
	Shri Chittaranjan Mohanty
	Son of Shri Niranjan Mohanty Jhapetapur Kharagpur, P.O:- Kharagpur, P.S:- Kharagpur Town, District:-Paschim
	Midnapore, West Bengal, India, PIN - 721301 Sex: Male, By Caste: Hindu, Occupation: Business, Citizen of: India,
	PAN No.:: BHFPM3903D, Status :Individual, Status : Not Executed

Identifier Details :			
Name & address			
Mr Harjendar Singh Son of Mr Gurmeet Singh Taljuli, P.O:- Kharagpur, P.S:- Kharagpur Town, District:-Paschim Midnapore, We Male, By Caste: Hindu, Occupation: Business, Citizen of: India, , Identifier Of Shr Bishal Singh, Shri Bikash Singh, Smt Khandi Shing			
Harjender singh	25/09/2017		

Trans	Transfer of property for L1				
SI.No	From	To. with area (Name-Area)			
1	Shri Koka Singh	Shri Saroj Kumar Nayak-0.386 Dec,Shri Chittaranjan Mohanty-0.386 Dec			
2	Smt Shanti Singh	Shri Saroj Kumar Nayak-0.386 Dec, Shri Chittaranjan Mohanty-0.386 Dec			
3	Shri Bishal Singh	Shri Saroj Kumar Nayak-0.386 Dec,Shri Chittaranjan Mohanty-0.386 Dec			
4	Shri Bikash Singh	Shri Saroj Kumar Nayak-0.386 Dec,Shri Chittaranjan Mohanty-0.386 Dec			
5	Smt Khandi Shing	Shri Saroj Kumar Nayak-0.386 Dec,Shri Chittaranjan Mohanty-0.386 Dec			
Transfer of property for L2					
SI.No	From	To. with area (Name-Area)			
1	Shri Koka Singh	Shri Saroj Kumar Nayak-0.206 Dec,Shri Chittaranjan Mohanty-0.206 Dec			
2	Smt Shanti Singh	Shri Saroj Kumar Nayak-0.206 Dec,Shri Chittaranjan Mohanty-0.206 Dec			
3	Shri Bishal Singh	Shri Saroj Kumar Nayak-0.206 Dec,Shri Chittaranjan Mohanty-0.206 Dec			
4	Shri Bikash Singh	Shri Saroj Kumar Nayak-0.206 Dec,Shri Chittaranjan Mohanty-0.206 Dec			
5	Smt Khandi Shing	Shri Saroj Kumar Nayak-0.206 Dec,Shri Chittaranjan Mohanty-0.206 Dec			
Trans	Transfer of property for L3				
SI.No	From	To. with area (Name-Area)			
1	Shri Koka Singh	Shri Saroj Kumar Nayak-0.26 Dec,Shri Chittaranjan Mohanty-0.26 Dec			
2	Smt Shanti Singh	Shri Saroj Kumar Nayak-0.26 Dec,Shri Chittaranjan Mohanty-0.26 Dec			
3	Shri Bishal Singh	Shri Saroj Kumar Nayak-0.26 Dec,Shri Chittaranjan Mohanty-0.26 Dec			
4	Shri Bikash Singh	Shri Saroj Kumar Nayak-0.26 Dec,Shri Chittaranjan Mohanty-0.26 Dec			
5	Smt Khandi Shing	Shri Saroj Kumar Nayak-0.26 Dec,Shri Chittaranjan Mohanty-0.26 Dec			
Transfer of property for L4					
SI.No	From	To. with area (Name-Area)			
1	Shri Koka Singh	Shri Saroj Kumar Nayak-0.1 Dec,Shri Chittaranjan Mohanty-0.1 Dec			
2	Smt Shanti Singh	Shri Saroj Kumar Nayak-0.1 Dec,Shri Chittaranjan Mohanty-0.1 Dec			
3	Shri Bishal Singh	Shri Saroj Kumar Nayak-0.1 Dec,Shri Chittaranjan Mohanty-0.1 Dec			
4	Shri Bikash Singh	Shri Saroj Kumar Nayak-0.1 Dec,Shri Chittaranjan Mohanty-0.1 Dec			
5	Smt Khandi Shing	Shri Saroj Kumar Nayak-0.1 Dec,Shri Chittaranjan Mohanty-0.1 Dec			

Land Details as per Land Record

District: Paschim Midnapore, P.S:- Kharagpur Town, Municipality: KHARAGPORE, Mouza: TALJULY

Sch No	Plot & Khatian Number	Details Of Land
L1	LR Plot No:- 487(Corresponding RS Plot No:- 270), LR Khatian No:- 568	Owner:কোকিল সিং, Gurdian:রাম, Address:নিজ, Classification:পশি, Area:0.05800000 Acre,
L2	LR Plot No:- 490(Corresponding RS Plot No:- 270), LR Khatian No:- 568	Owner:কোকিল সিং, Gurdian:রাম, Address:নিজ, Classification:পশি, Area:0.03100000 Acre,
L3	LR Plot No:- 491(Corresponding RS Plot No:- 270), LR Khatian No:- 568	Owner:কোকিল সিং, Gurdian:রাম, Address:নিজ, Classification:পশি, Area:0.03900000 Acre,
L4	LR Plot No:- 492(Corresponding RS Plot No:- 270), LR Khatian No:- 568	Owner:কোকিল সিং, Gurdian:রাম, Address:নিজ, Classification:পশি, Area:0.01500000 Acre,

Endorsement For Deed Number: I - 101007857 / 2017

On 25-09-2017

Presentation(Under Section 52 & Rule 22A(3) 46(1), W.B. Registration Rules, 1962)

Presented for registration at 14:00 hrs on 25-09-2017, at the Office of the A.D.S.R. KHARAGPUR by Smt Khandi Shing , one of the Executants.

Certificate of Market Value(WB PUVI rules of 2001)

Certified that the market value of this property which is the subject matter of the deed has been assessed at Rs 13,36,608/-

Admission of Execution (Under Section 58, W.B. Registration Rules, 1962)

Execution is admitted on 25/09/2017 by 1. Shri Koka Singh, Son of Late Rajen Singh, Mirpur, P.O: Hijli, Thana: Kharagpur, , Paschim Midnapore, WEST BENGAL, India, PIN - 721306, by caste Schedule Tribe, by Profession Cultivation, 2. Smt Shanti Singh, Wife of Late Baburam Singh, Mirpur, P.O: Hijli, Thana: Kharagpur, , Paschim Midnapore, WEST BENGAL, India, PIN - 721306, by caste Schedule Tribe, by Profession House wife, 3. Shri Bishal Singh, Son of Late Baburam Singh, Mirpur, P.O: Hijli, Thana: Kharagpur, , Paschim Midnapore, WEST BENGAL, India, PIN - 721306, by caste Hindu, by Profession Cultivation, 4. Shri Bikash Singh, Son of Late Baburam Singh, Mirpur, P.O: Hijli, Thana: Kharagpur, , Paschim Midnapore, WEST BENGAL, India, PIN - 721306, by caste Schedule Tribe, by Profession Cultivation, 5. Smt Khandi Shing, Wife of Late Lakhi Singh, Mirpur, P.O: Hijli, Thana: Kharagpur, , Paschim Midnapore, WEST BENGAL, India, PIN - 721306, by caste Schedule Tribe, by Profession House wife

Indetified by Mr Harjendar Singh, , , Son of Mr Gurmeet Singh, Taljuli, P.O: Kharagpur, Thana: Kharagpur Town, , Paschim Midnapore, WEST BENGAL, India, PIN - 721301, by caste Hindu, by profession Business

Payment of Fees

Certified that required Registration Fees payable for this document is Rs 13,366/- (A(1) = Rs 13,366/-) and Registration Fees paid by by online = Rs 13,366/-

Description of Online Payment using Government Receipt Portal System (GRIPS), Finance Department, Govt. of WB Online on 25/09/2017 2:43PM with Govt. Ref. No: 192017180084378331 on 25-09-2017, Amount Rs: 13,366/-, Bank: State Bank of India (SBIN0000001), Ref. No. IK00HUDWJ3 on 25-09-2017, Head of Account 0030-03-104-001-16

Payment of Stamp Duty

Certified that required Stamp Duty payable for this document is Rs. 80,196/- and Stamp Duty paid by by online = Rs 75,196/-

Description of Online Payment using Government Receipt Portal System (GRIPS), Finance Department, Govt. of WB Online on 25/09/2017 2:43PM with Govt. Ref. No: 192017180084378331 on 25-09-2017, Amount Rs: 75,196/-, Bank: State Bank of India (SBIN0000001), Ref. No. IK00HUDWJ3 on 25-09-2017, Head of Account 0030-02-103-003-02

frank

Jaydip Maity
ADDITIONAL DISTRICT SUB-REGISTRAR
OFFICE OF THE A.D.S.R. KHARAGPUR

Paschim Midnapore, West Bengal

On 17-11-2017

Certificate of Admissibility(Rule 43, W.B. Registration Rules 1962)

Admissible under rule 21 of West Bengal Registration Rule, 1962 duly stamped under schedule 1A, Article number : 23 of Indian Stamp Act 1899.

Payment of Stamp Duty

Certified that required Stamp Duty payable for this document is Rs. 80,196/- and Stamp Duty paid by Stamp Rs 5,000/- Description of Stamp

1. Stamp: Type: Court Fees, Amount: Rs.10/-

2. Stamp: Type: Impressed, Serial no 21631, Amount: Rs.5,000/-, Date of Purchase: 22/09/2017, Vendor name: Debabrata Bhanja

frank

Jaydip Maity
ADDITIONAL DISTRICT SUB-REGISTRAR
OFFICE OF THE A.D.S.R. KHARAGPUR

Paschim Midnapore, West Bengal

Certificate of Registration under section 60 and Rule 69.
Registered in Book - I
Volume number 1010-2017, Page from 141513 to 141542
being No 101007857 for the year 2017.



(Jaydip Maity) 17/11/2017 16:48:14
ADDITIONAL DISTRICT SUB-REGISTRAR
OFFICE OF THE A.D.S.R. KHARAGPUR
West Bengal.

(This document is digitally signed.)